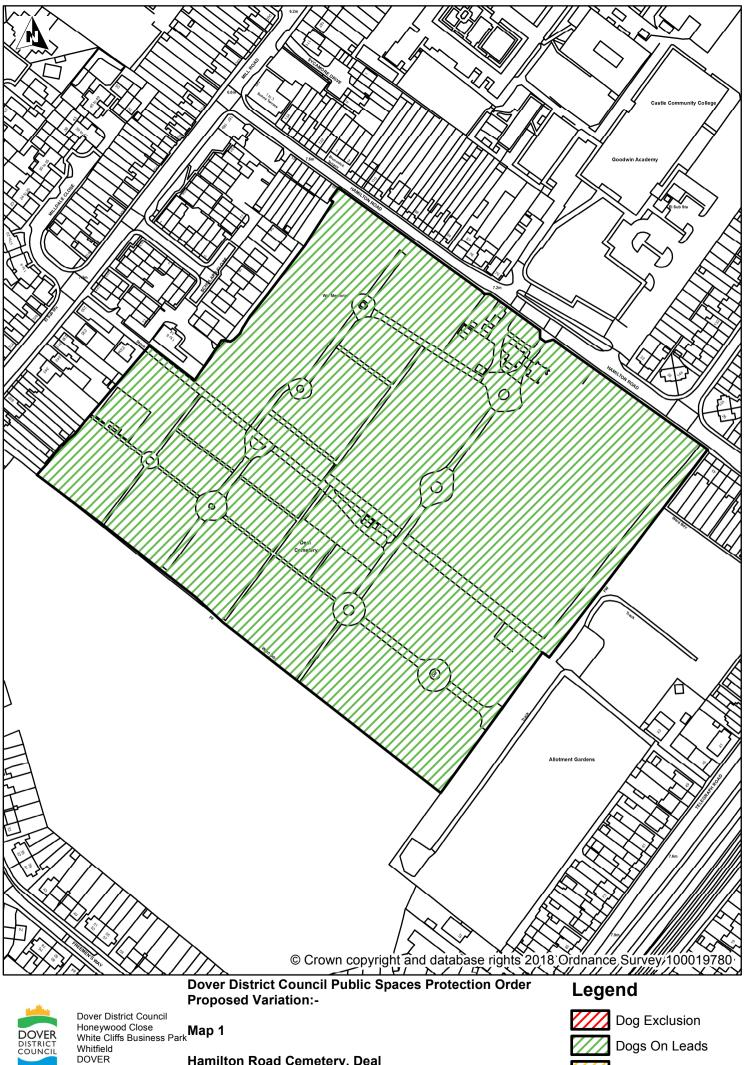


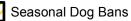
## Appendix 3

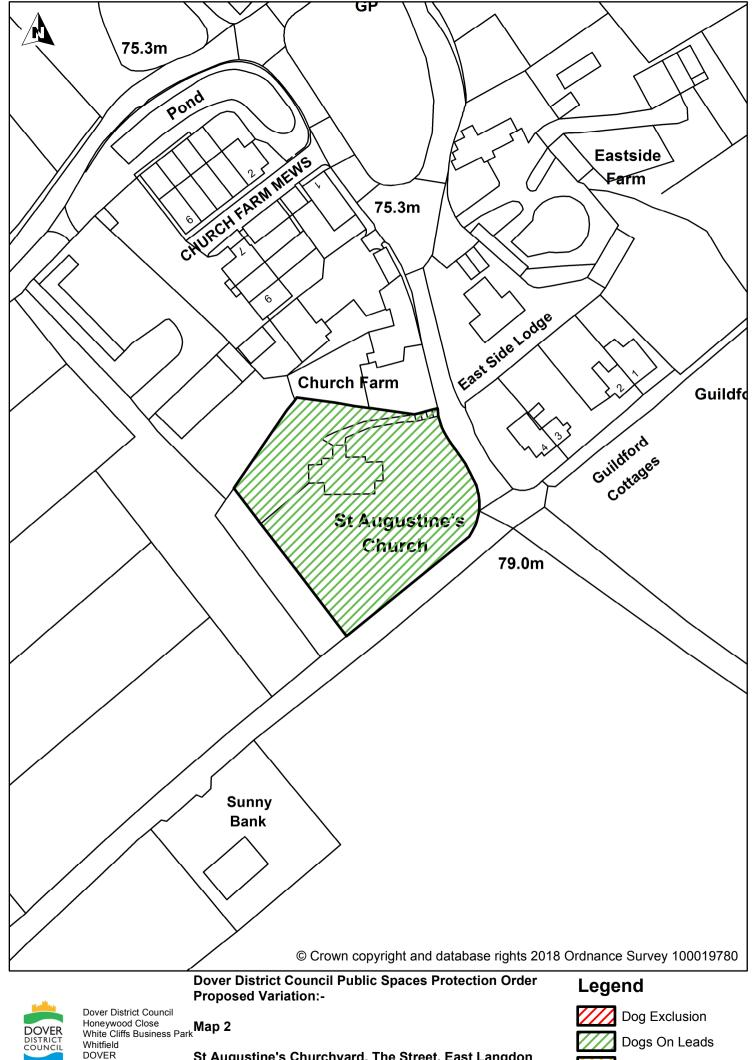
## Summary of proposed variations to July 2018 PSPO.

- 1. Hamilton Road Cemetery, Deal
- 2. St Augustine's Churchyard East Langdon
- Walkway that runs adjacent to River Dour leading to Kearsney Abbey (Café side) accessed from Minnis Lane
- 4. Sandwich Nature Reserve,
- 5. St Clements Churchyard, Sandwich
- 6. Sandwich Bay
  - a. Prince Golf Course Dunes (Dogs on Leads)
  - b.Sandwich Mudflats and Salt Marshes (Dog Exclusion)
- 7. Enclosed Children's Play Area, Whitfield Recreation Ground.



CT16 3PJ





St Augustine's Churchyard, The Street, East Langdon

CT16 3PJ



**Dover District Council Public Spaces Protection Order Proposed Variation:-**

## Legend



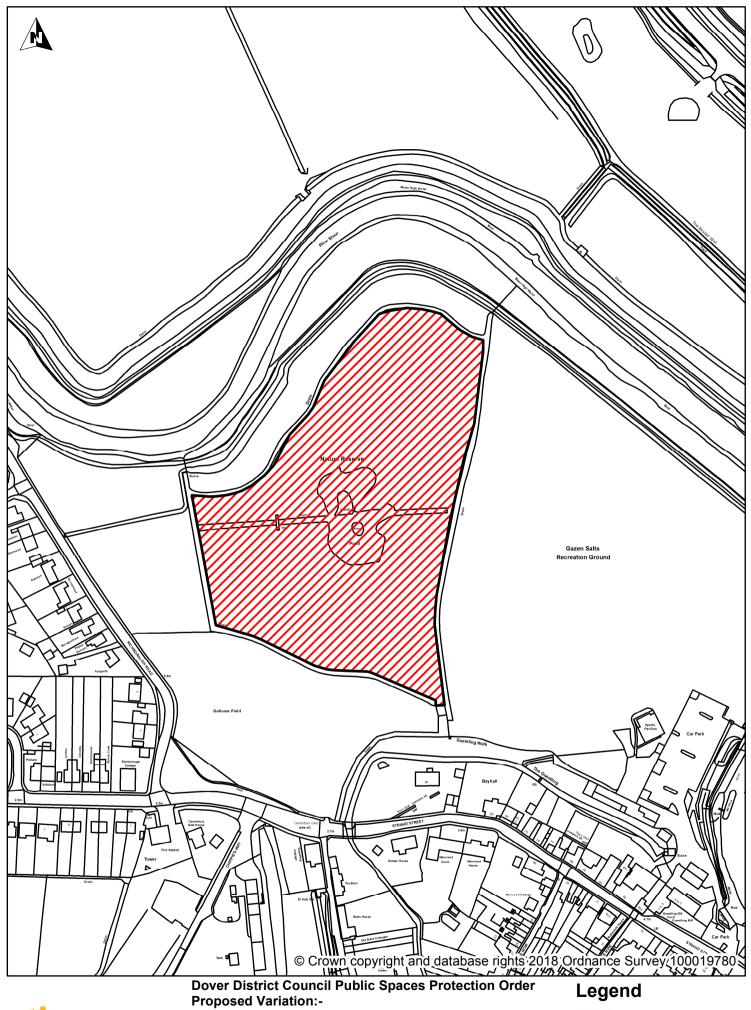
Dogs On Leads

Seasonal Dog Bans

Kearsney Abbey (Cafe Side) and Walkway Adjacent Abbey Lake Accessed from Minnis Lane



Dover District Council Honeywood Close White Cliffs Business Park Map 3 Whitfield DOVER CT16 3PJ



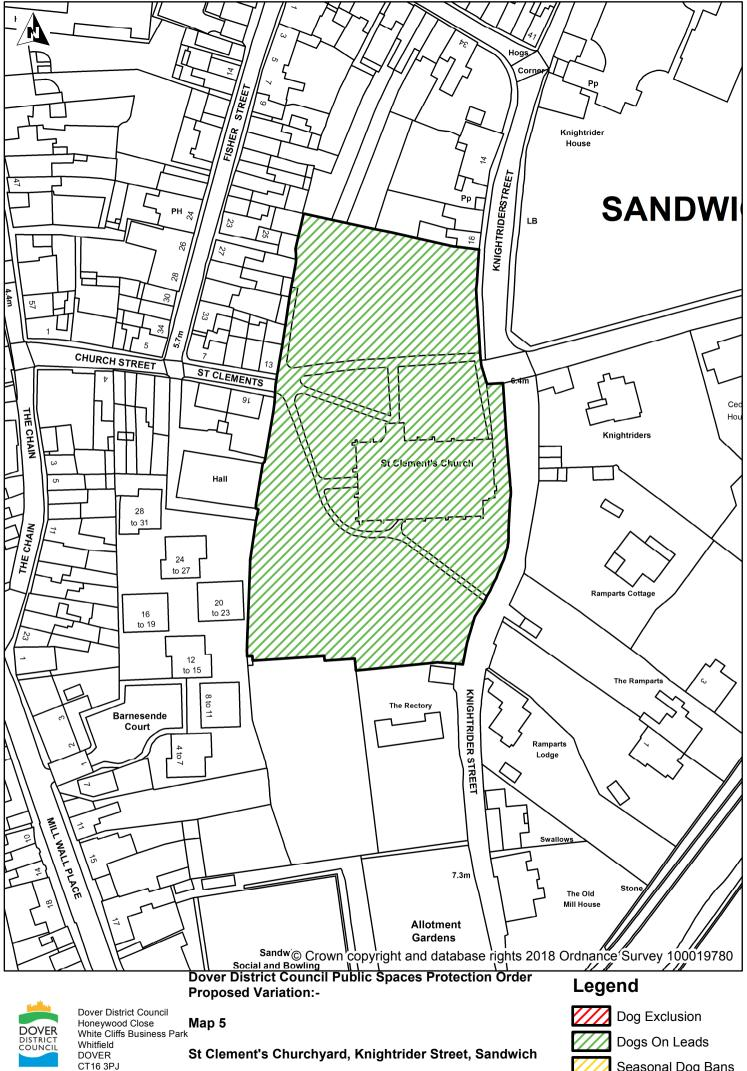


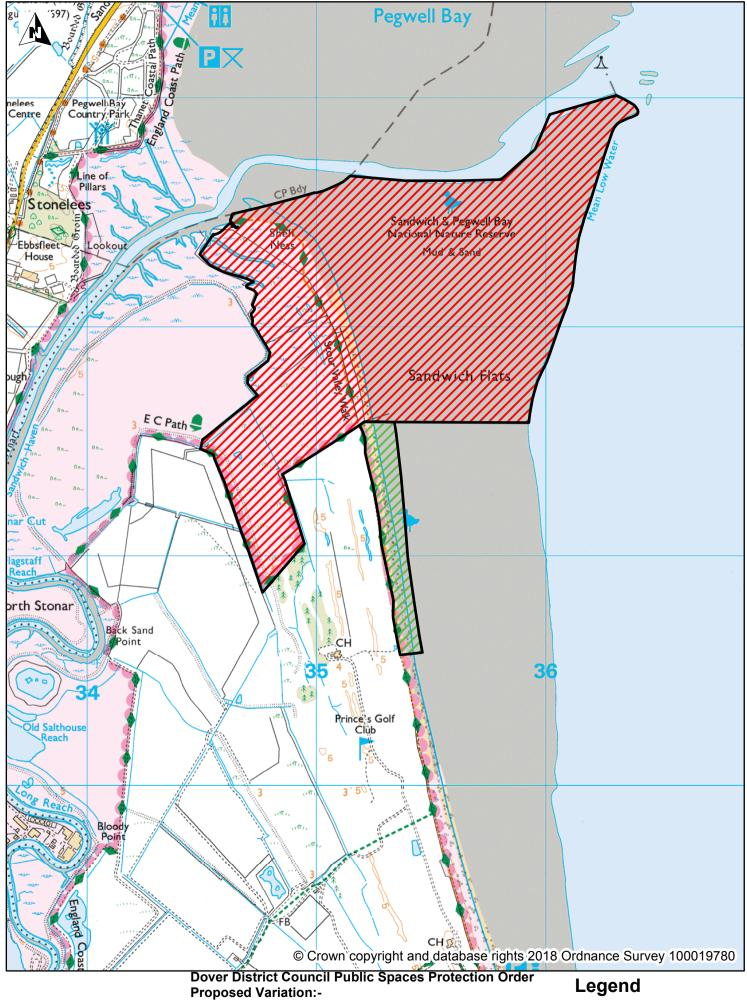
Dover District Council Honeywood Close White Cliffs Business Park Whitfield DOVER CT16 3PJ

Sandwich Nature Reserve Off Gazen Salts, Sandwich

Dog Exclusion

Dogs On Leads







Dover District Council Honeywood Close White Cliffs Business Park Map 6 Whitfield DOVER

CT16 3PJ

Princes Golf Course Dunes and Sandwich Bay Mudlfats and Salt Marshes

Legend



Dog Exclusion Dogs On Leads

